

#### Redistricting Map Instructions

City of Palm Springs



Best Best & Krieger

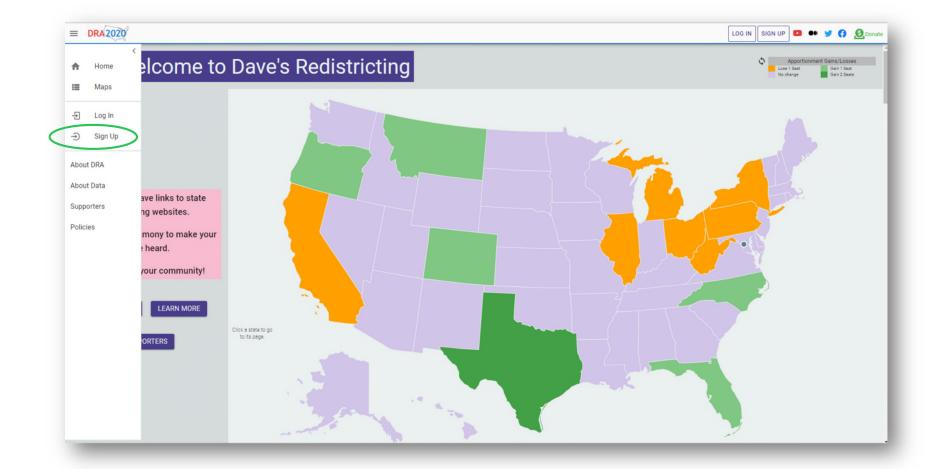


Company/BestBestKrieger



@BBKlaw





#### **Getting Started**

To get started, visit: <a href="https://davesredistricting.org/">https://davesredistricting.org/</a>

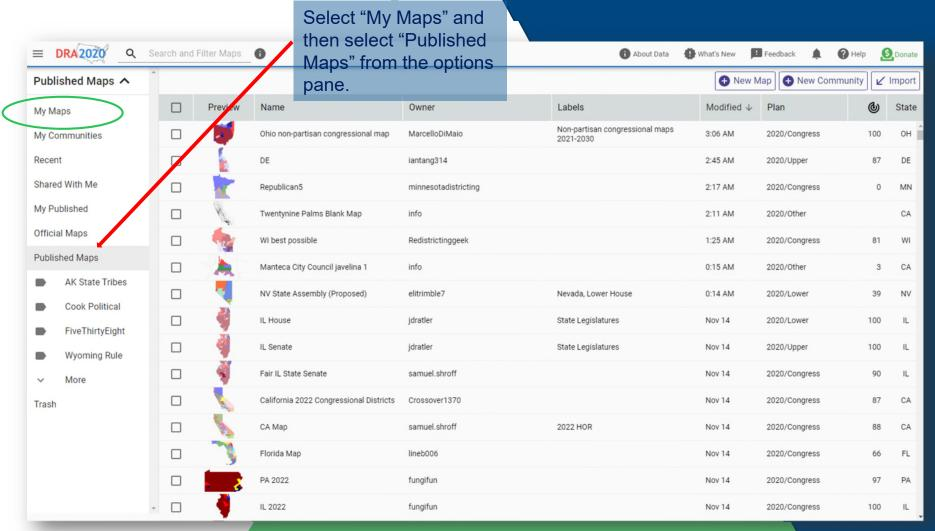
• Sign up to create a free-to-you account.



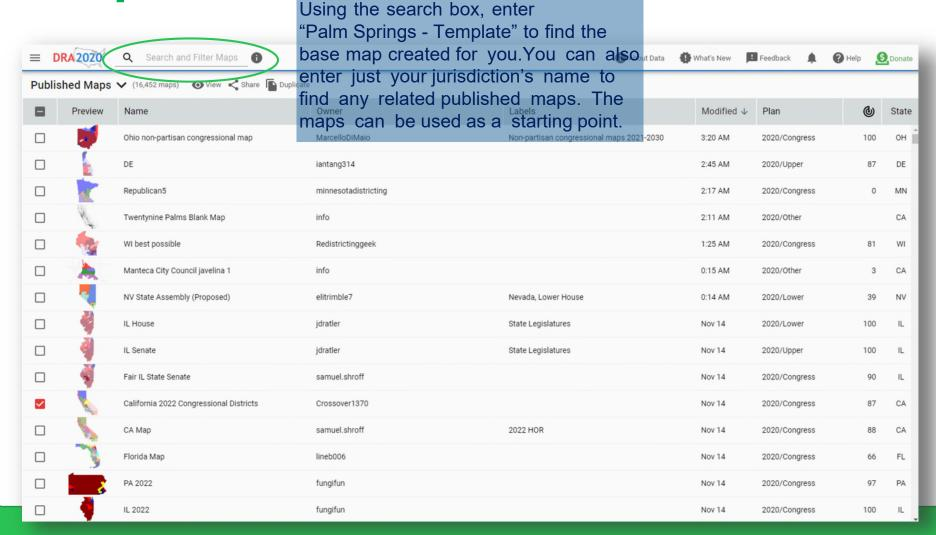
### **Draft Maps**

<b>■ DRA2020</b>	Q Search and Filter Maps				LOG IN SIGI	N UP	Donate
	ans)	Owner	Lahale	Modified	Plan	<b>@</b>	State
	To access publish	•	or to start drawing your nes located in the top left	May 2	2010	100	AK
	AK 2018 Upper State Hoporner of the page	and select	t "Maps" from the options	Feb 27, 2020	2010	81	AK
→ Sign Up	AK 2020 State House pane.	dra2020	Using Latest Census & Voting Age data	Nov 9	2020/Lower	100	AK
About DRA About Data Supporters Policies	AK 2020 State Senate	dra2020	Using Latest Census & Voting Age data	Nov 9	2020/Upper	92	AK
	AL 116th Congressional	dra2020		May 2	2010	21	AL
	AL 2018 Lower State House	dra2020		Мау 3	2010	100	AL
	AL 2018 Upper State House	dra2020		Nov 5, 2019	2010	93	AL
	AL 2020 Congressional	dra2020	Using Latest Census & Voting Age data	Nov 9	2020/Congress	8	AL
	AL 2020 State House	dra2020	Using Latest Census & Voting Age data	Nov 9	2020/Lower	86	AL
	AL 2020 State Senate	dra2020	Using Latest Census & Voting Age data	Nov 9	2020/Upper	73	AL
	AR 116th Congressional	dra2020		Apr 29	2010	53	AR
	AR 2018 Lower State House	dra2020		Nov 5, 2019	2010	80	AR
	AR 2018 Upper State House	dra2020		Nov 5, 2019	2010	67	AR
	AR 2020 Congressional	dra2020	Using Latest Census & Voting Age data	Nov 9	2020/Congress	57	AR
	AR 2020 State House	dra2020	Using Latest Census & Voting Age data	Nov 9	2020/Lower	92	AR

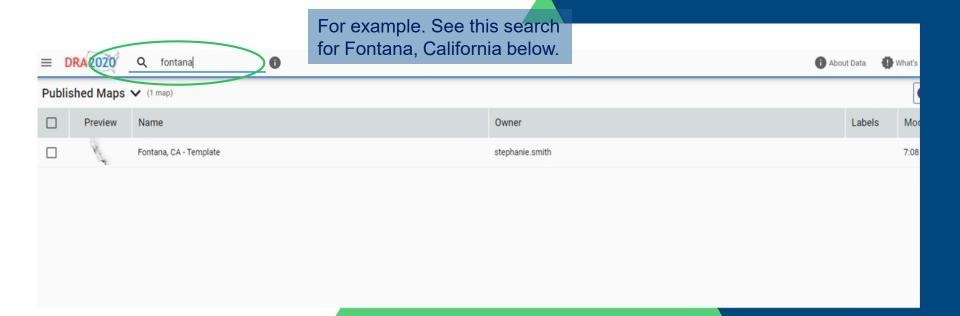
#### **Published Maps**



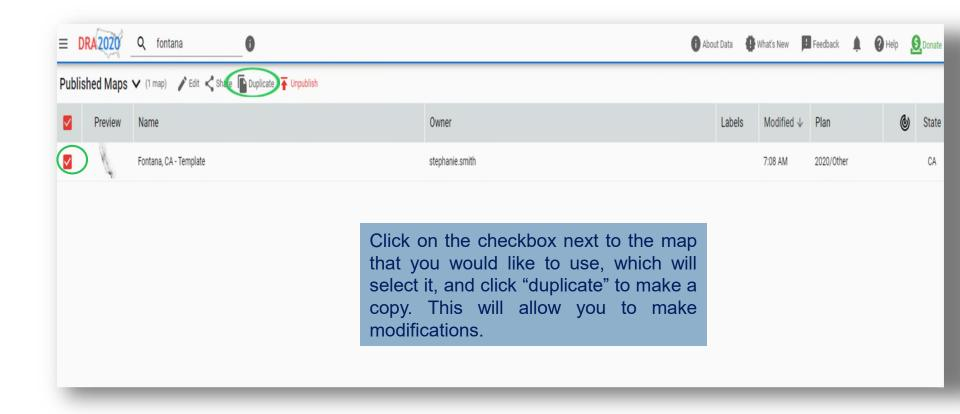
#### Map Search



#### **Map Search**



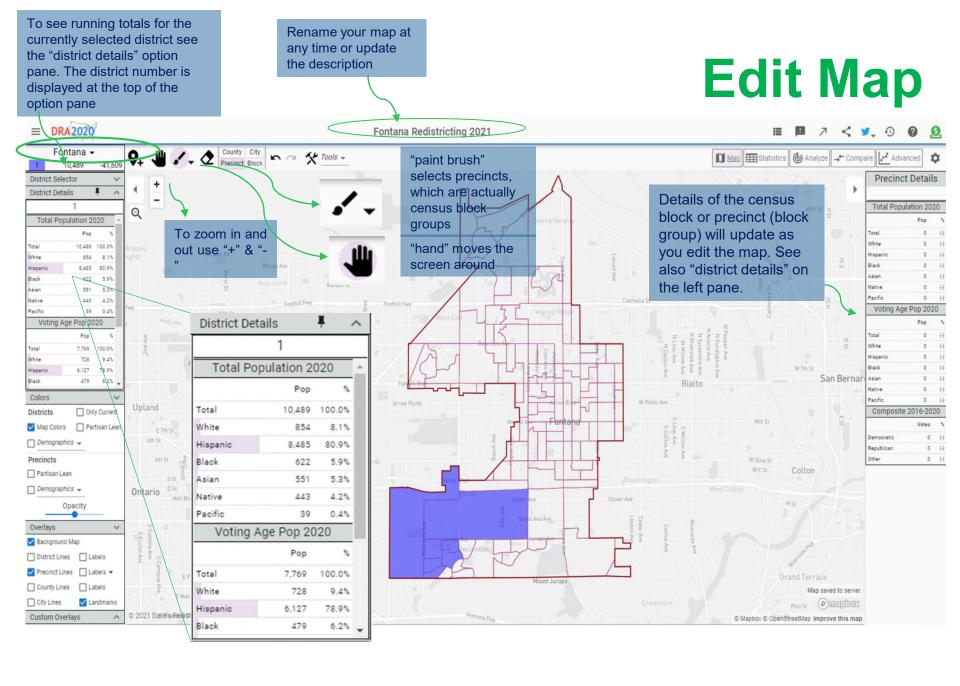
#### **Duplicate Map**



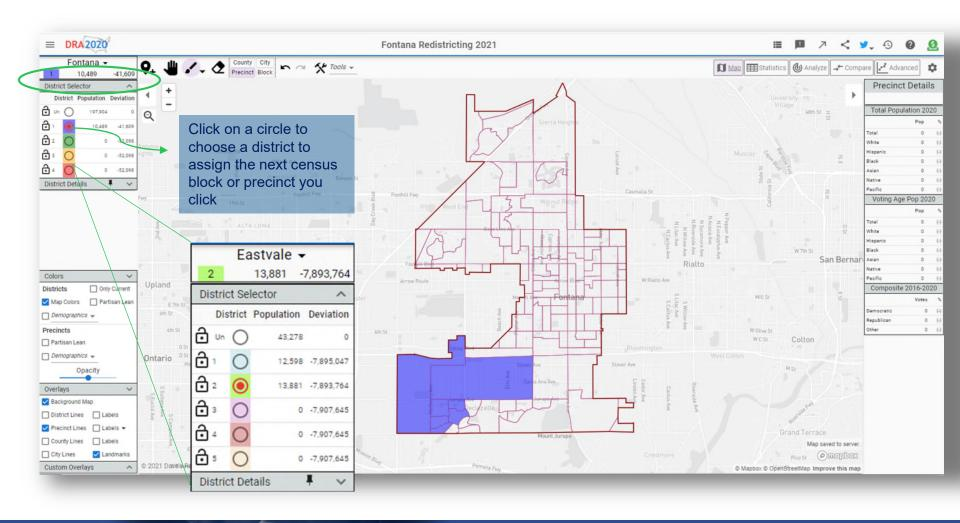
#### Rename Map

With the duplicate map still selected, select "Rename" to name and add a description for your new map, and then click "Edit" to begin modifying your new draft map.

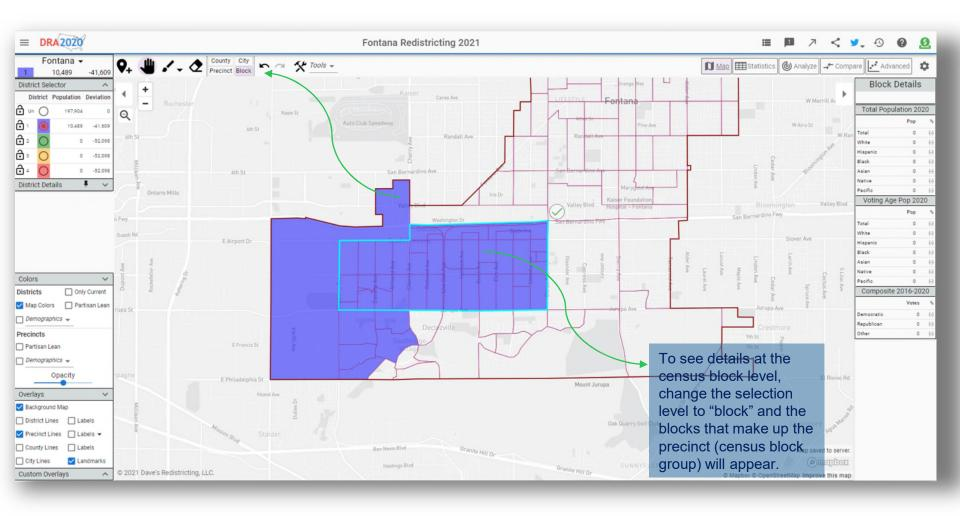




#### **Edit Map Continued**



#### **Edit Map Continued**



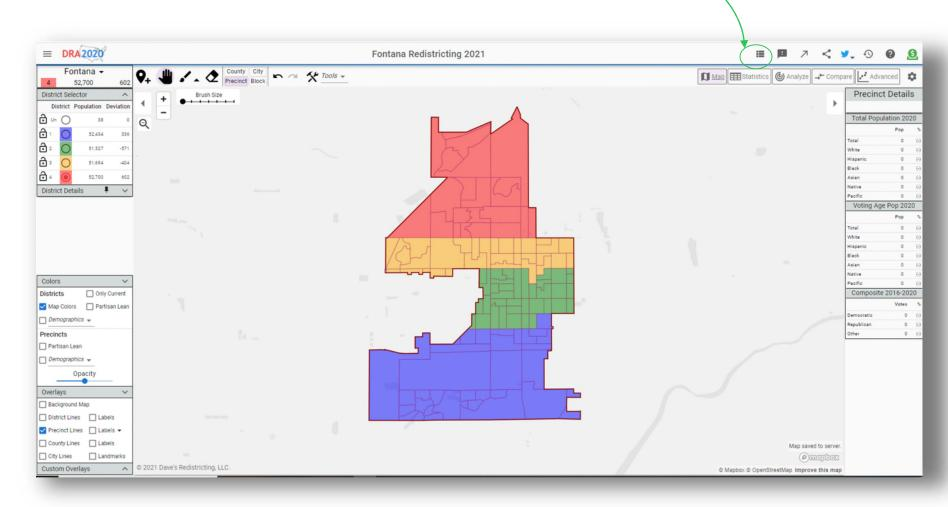
#### **Tips for Quality Maps**

- Districts are compact (uniform shapes, recognizable shapes, not elongated or thinly sliced across the jurisdiction
- Districts are contiguous
- Districts are relatively equal in population, with a deviation no greater than 10% from the least populated to the greatest populated district. For example, if the ideal district should contain 1000 people, you could have one district that contains 950 people (5% under the ideal) and one district that contains 1050 people (5% over the ideal), with the other districts falling somewhere in between. The total deviation would be an acceptable 10%
- Districts keep neighborhoods and other communities of interest, like territories around schools, around landmarks, etc., together

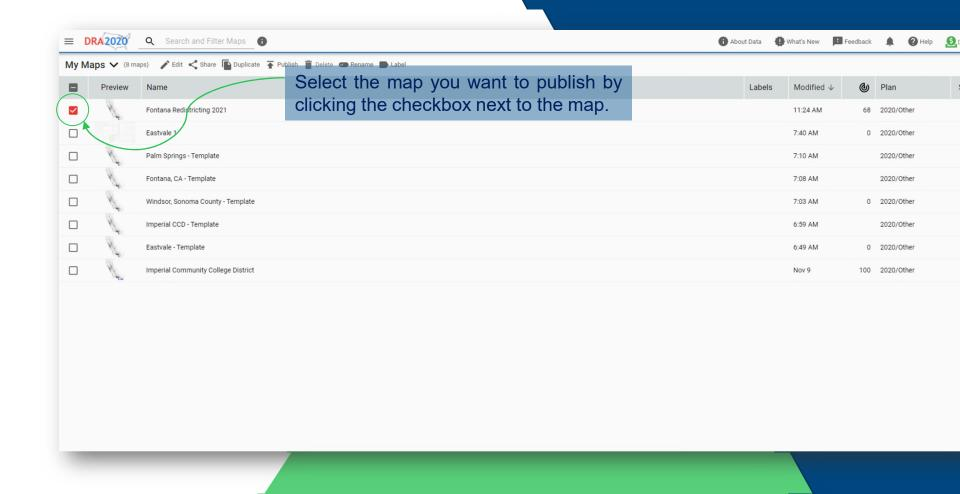


## Finalize Map

When you are finished, click on the "Maps" icon located on the top ribbon.



#### Finalize Map Continued



#### **Publish Map**

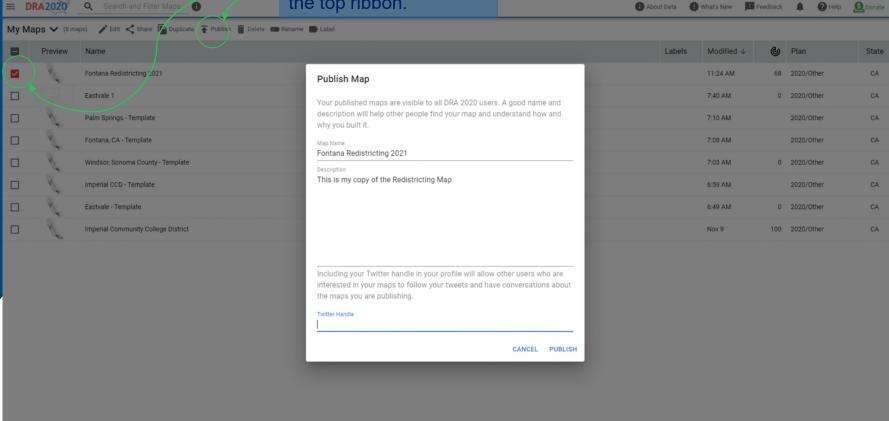
Once selected. click the publish icon located in 1 About Data What's New Feedback A Pelp Donate DRA 2020 Q Search and Filter Maps the top ribbon. Modified ↓ 68 2020/Other Publish Map 7:40 AM 0 2020/Other Your published maps are visible to all DRA 2020 users. A good name and description will help other people find your map and understand how and Palm Springs - Template 7:10 AM 2020/Other CA why you built it. Fontana, CA - Template 7:08 AM 2020/Other CA Fontana Redistricting 2021 Windsor, Sonoma County - Template 7:03 AM 0 2020/Other Description This is my copy of the Redistricting Map Imperial CCD - Template 6:59 AM 2020/Other Eastvale - Template 6:49 AM 0 2020/Other Imperial Community College District 100 2020/Other Including your Twitter handle in your profile will allow other users who are interested in your maps to follow your tweets and have conversations about the maps you are publishing. Twitter Handle CANCEL PUBLISH

This is one way to share your map with your jurisdiction. By publishing it anyone will be able to see it.

Publish Map

Once selected, click the publish icon located in the top ribbon.

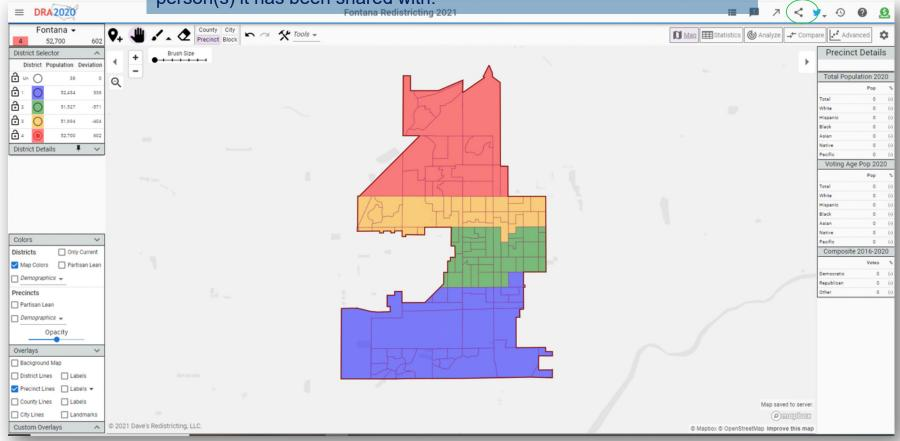
Once published, you <u>must</u> send an email to the City with your map name to inform them that you have published a map. The email for the City's redistricting consultant is <u>Stephanie.Smith@bbklaw.com</u>



Published maps may be viewed by anyone. They may also be duplicated for others to use as a base map. They cannot be altered by anyone other than the "owner" or creator of the map.

#### **Share a Map**

When you are finished, you can also share the map directly with the City's redistricting consultant, or anyone else you want to see the map. Shared maps that are not published can only be viewed by the person(s) it has been shared with.



# **Share a Map Continued**

Copy the link that populates in the box, then send via email to your jurisdiction, or anyone else you want to review your map. The email for Palm Springs' redistricting process is Stephanie.Smith@bbklaw.com

